National League 2022/23

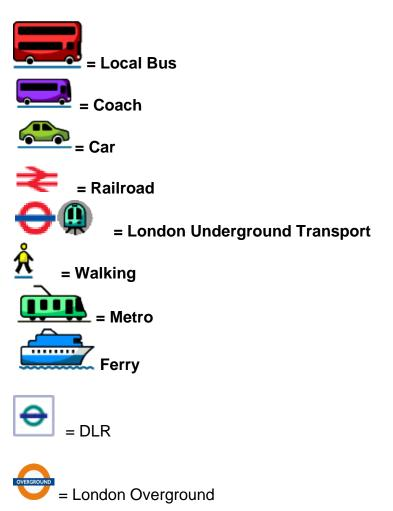


John Aitken

Here new guide book to the football grounds of the Football National League Premier, North & South Divisions.

The guide this year incorporates what transport you can use and how to get there by the quickest way although it may be different from your area and this guide was incorporated with the Non-League to Level 5 to Level 6 of the League Pyramid. We also have a the extreme Ground hoppers guide on Level 1 to 12 from doing the 92 which has been updated for the 2020/21 and that is in its 43 year.

The symbols are:



John Aitken The Editor

Front Cover - The Dolls House Bradford Park Avenue FC



The Football Conference Premier Division along with North Division and South Division are part of Step 1 and 2 of the pyramid that leads to the Football League.

Aldershot Town

Ground - ESS Stadium (The Recreation Ground), High St, Aldershot, GU11 1TW

Main Telephone No: 01252 320 211

Fax No: 01252 324 347

Capacity: 7,100 (Seated 2,136)
Team Nickname: The Shots
Year Ground Opened: 1926
Undersoil Heating: No
Shirt Sponsors: Bridges
Kit Manufacturer: Adidas

First Kit: Blue and Red stripes with Blue Shorts and blue socks

Away Kit: White shirts blue shorts Red and blue socks

Website: www.theshots.co.uk

Programme: £3



Ground Guide

The interior of the ground hasn't changed since the days of Aldershot FC who went bust in 1992. A new Club was born a few weeks later called Aldershot Town, who took over the Recreation Ground.



The ground has plenty of trees visible around its perimeter boundary and on the side is the North End is the Main Stand, which was built in the late 1930's. This is partly covered to the rear, having small sets of steps in front of it. It once was all terraces, but a number of seats have now been added to the middle portion of the stand, with terrace still present on either side.



Opposite is the South Stand, which is another covered seated stand, which looks a lot more modern than its age suggests (it was built in 1929). This stand only runs for around the half the length of the pitch, sitting astride the halfway line.

At one end is the East Bank covered terrace. This stand has a classic looking barrel shaped roof and has a number of supporting pillars running across the front of it.



Opposite is the High Street End. Until 2013 this area was unused for spectators having just a narrow path and some advertising hoardings. However to help the Club comply with League rules stipulating the number of seats that a ground must have, then a small prefabricated covered area was erected on one side of this end (towards the Main Stand).

Called the Community Stand it comprises just four rows of seats and only runs from the corner flag to the goal area. It has a total seating capacity of 250. On the other side of this end is a two storey green portakabin that serves as a Police Control Box, otherwise this end is unused for spectators.



The ground benefits from an impressive set of floodlights and in September 2013 the ground was renamed the Electrical Services Stadium in a three year corporate sponsorship deal.

Driving to the Ground





From M25 Junction 10 then take A3 towards Guildford. At Guildford, turn off onto the A31 (Hog's Back) leading to Farnham (the exit is on the crest of a hill just past BP garage). From the A31 Hog's Back, take the A331 towards Camberley and turn off at Aldershot (the first exit). Follow the A323 towards Aldershot town centre, and once past Manor Park (on the left) continue on under the bridge. The Recreation Ground is just past the bridge on the right.

South



Leave the M3 at Junction 4 and take the A331 towards Farnborough/Aldershot. Continue towards Aldershot passing the North Camp turn off. At the next junction (Aldershot South) turn right at the roundabout towards Aldershot Town Centre (A323). Keep straight on this road and after going under a railway bridge, the ground is visible on your right.

South West



Take the A358 then the A303 and just past Popham Airfield merge onto the A30 then the A3 just before junction 6 and follow the above directions from the south

Public Transport



Take the South West Trains to **Aldershot Railway Station** which is less than a ten minute walk away from the ground. Upon leaving the train station, go down the station approach and turn right into Arthur Street. Continue down Arthur Street, then turn right into Victoria Road, at the bottom of the road you will see floodlights of the Recreation Ground in front of you cross over the High Street at the pedestrian crossing the ground is in front of you. Or you can go down Windsor Way into Victoria Street.

Admission

Adults £17,

Concessions £13,

Under 16's £9,

Under 16's £6

Family Tickets: 1 Adult + 1 under 16's £20, 1 Adult + 2 under 16's £23

Where to Drink Locally

<u>The Beehive</u> Aldershot is an away friendly pub is located at 264 High Street three minutes from the station just turn right and walk down the High Street friendly staff and decent food

<u>The Crimea Inn</u> on Crimea Rd is 200 yards away from the Station Friendly family run pub close to the football ground with a pool table, 2-3 ales on tap and well-priced pub grub available.

Altrincham

Ground - Moss Lane Altrincham, Cheshire WA15 8AP

Telephone - 0161 928 1045 Capacity: 6,085 (1,154 seated) Year Ground Opened: 1910 Team Nickname: The Robins

Undersoil Heating: No

Shirt Sponsors: J Davidson Scrap Metal

Kit Manufacturer: Adidas

First Kit: White and Red stripes with Black Shorts and blue socks

Away Kit: Yellow shirts Black shorts Red and White socks **Third Kit**: Grey shirts Black shorts Red and White socks

Website: www.Altrinchamfc.com

Programme: £3



Ground Guide

The ground has a capacity for 6,085 of which over the ground there are 1135 seats the Golf End and opposite the stand at The Popular End have covered enclosure that runs the full length of the pitch, made unusual by having a section in the middle that has a higher roof compared to either side beside the stand but the Moss Lane is uncovered but there are plans to cover this with a seated stand to bring capacity up. If it's a local derby match and the Police ask on segregation then the Away fans get the Hale End and part of the main stand in the ground.

Driving to the Ground



From The South:

Leave the M6 at Junction 19, and take the A556 towards Manchester Airport. At the large roundabout junction with the M56, turn right onto the M56, still heading towards Manchester Airport then leave at Junction 6 and take the A538 towards Hale Barns/Altrincham. After two miles you will go through the traffic lights that is the junction with the A5144 Delahays Road. After these traffic lights take the third right into Westminster Road. Carry straight on down Westminster Road, which becomes Bancroft Road and then Moss Lane. The ground is down on the right.



From The North:

Leave the M6 at Junction At junction 30, exit onto M61 toward Manchester/ Bolton/ Leeds/ Blackburn/ M62/ M65 Keep right at the fork, follow signs for M60/ M62/ M6/ Ring Road West/ Ring Road South/ Manchester Airport/Trafford Park/ Liverpool/ Birmingham and merge onto M60 At junction 5, exit onto Princess Parkway/A5103 toward Chester/ Birmingham/ M6/M56/Manchester Airport then take the A560 ramp to Sharston/ Altrincham/ Baguley.



Main Stand

At the roundabout, take the third exit onto Altrincham Rd/A560 at the second roundabout take a left into Thorley Lane then after one roundabout take the second on the right into Grove Road and at the crossroads take a right into Moss Lane the ground is on the left. There is limited parking at the ground so find a place in the local streets around the ground.



Golf Road End

Public Transport



Train to Manchester Piccadilly Railway Station then walk out to Piccadilly Metro Stop and take the Purple Line Tram to Altrincham Metro Stop walk down to the next junction then turn left into Cross Street over the bridge past Tesco walk straight down the road its about 20 minutes the ground is on the left.

Admission

Adults £15 Over 65's/Students £10 Under 16's £5

Where to Drink

The George Hotel in Moss Lane is the best of both worlds good food and is close to the ground about five minutes. Other good pubs not far from the ground are The Victoria at 29 Stamford Street, Station Hotel at 44 Stamford New Road and The Slug & Lettuce at 31 Stamford New Road all sell a good range of beers and ciders as well as wine.

Barnet

Ground - The Hive London Camrose Avenue, Edgware, HA8 6AG

Main Telephone No - 020 8381 3800

Capacity: 5,634 (Seats 3.434)

Team Nickname: Bees

Year Ground Opened: 2013

Pitch Size: 102m x 66m Undersoil Heating: No Shirt Sponsors: Cannon Kit Manufacturer: jako

First Kit: Gold Shirt with Black Shorts and black socks **Away Kit**: White shirts White shorts White socks

Website: www.barnetfc.co.uk

Programme: £3



(Barnet FC)

History Facts & Records

Founded - 1888

Years at Today's Ground – 3 years

First Admitted to the Football League – 1991

First Official Floodlit Match – August 1976 Underwood Park

Highest Attendance – 11,026 v Wycombe Wanderers FA Amateur Cup 4th round 1951–52 Underwood Park

Highest Score for – 7-0 v Wycombe Wanderers Conference League 15/9/87, 7-0 Blackpool Division Three 11/11/2000

Highest Against – 1-9 Peterborough United Division Three 5/9/1998

Highest Scorer in a Season – 56 Arthur Morris in Athenian League 1929/30

Highest Scorer Overall – 413 Arthur Morris 1927 - 36

Player with most First Team Appearances – 648 Leslie (Les) Eason 1965 - 78

Ground Guide

The Hive Stadium first opened in 2013, and had been home to Barnet Football Club ever since. Capable of accommodating 5,634 supporters including 3,434 of those seated have spent 106 years at Underwood Park.

The stadium itself is located within a sizeable park/playing fields area, with a London Underground line running behind one side of the ground on a raised embankment. When walking down through the park towards the stadium from the direction of Canons Park station, then you can see the Arch over Wembley Stadium in the far distance.



On one side of the ground is the West Stand which is the largest at the ground and is all seated single tiered stand that houses just fewer than 2,700 fans. On the opposite side is the East Stand. It is an office building that has had its roof extended outwards towards the pitch, and then had six rows of seats installed in front of it, leaving a large back wall exposed of the office building. Oddly the roof doesn't extend the whole length of the stand, meaning that some of these seats are uncovered.

Both sides of the stadium have small electronic scoreboards mounted at the back. At the South End of the ground is a small covered terrace which is only a few rows high and has a capacity of around 800..The Hive Stadium is completed with a set of odd looking floodlights.

The new North Stand with 1,890 people covered where the away fans will be housed permanent with part of the main stand if the opposition is big enough but it will only be two

sections.



North Terrace

Driving to the Ground

North



Take the M1 to Junction 4 onto Edgware Way/ Watford By-Pass/ A41 Harrow/ Edgware then after a mile take the third exit at the roundabout onto Spur Road and then at the next roundabout take the first exit onto Stonegrove Drive the High Street to the lights at the crossroads just before the Community Hospital (on the Left) there take a right into Camrose Avenue the entrance to the ground is on the right and is signposted Barnet Training ground and take the road up between the houses.

South/South West



From the South take the M25 to Junction and join the M4 and from the South West take the M4 and from there take junction 3 of the M4 take the A312 exit to Harrow/ Hayes/ Hounslow/ Heathrow Airport then at the roundabout take the first exit onto the Parkway.

Follow the A312 through the next five roundabouts till you get to Northolt Park Station take the right fork into Northolt Road (A349) go straight on at the next two roundabouts following the A349 to Harrow on the Hill just before the rail station at the Hill roundabout take the second exit into Lowlands Road and continue down this road past the hospital and University of Westminster Campus (on the right) to Gayton Roundabout there take the second exit into Kenton Road after a mile and a half you will come to traffic lights with Magnet showroom on your left take a left into Charlton Road.

At the next roundabout keep to the right hand lane and take the third exit into Taunton Road this becomes Camrose Avenue and the ground is signposted on the left so take a left down to the training ground

Public Transport & Walking



The nearest tube station to the ground is **Cannons Gate Underground Station** on the Jubilee Line turn left and walk down Whitechurch Lane after 200 yards cross the road take the path between the houses down past the Training pitches to The Hive which is on the right and the entrance to the ground is just past the banquet hall.



East Stand

Admission

Adults £17, Concessions £13, Under 12's £8

Where to Get a Drink

Take a right out of Cannons Gate station and few yards is Moranos a family oriented Irish pub with good food and friendly staff and there are 6 pubs on Edgware High Street will meet any neutral or away supporter.

Away supporters are treated to their own bar within the stadium, behind the Main Stand. This spacious well-presented bar which serves real ale has screens showing BT & Sky Sports and serves food such as chilli and rice. The bar is open throughout the game and for a short time after the final whistle.

Boreham Wood

Ground - Broughinge Road, Borehamwood, WD6 5AL

Telephone - 0208 953 5097 Capacity: 4,502 (600 seated) Team Nickname: The Wood Year Ground Opened: 1950 Undersoil Heating: No

Shirt Sponsors: Barnet Southgate College

Kit Manufacturer: Erra

First Kit: White Shirt with White Shorts and black socks **Away Kit**: sky blue shirts White shorts White socks **Website**: www.borehamwoodfootballclub.co.uk

Programme: £3



Ground Guide

Meadow Park it has a capacity of 4,502 with 600 seats and has uncovered terracing behind both goals and covered terracing that runs the length of the pitch opposite the main stand.

The new East Stand was officially opened by Arsene Wenger was opened in 2014 which has a capacity of 1,200 seats and is covered. It is quite steep, meaning that fans are kept close to the playing action. There is a clock situated on the front of the roof in the centre.

There is a 'plinth' area above which is used as a television gantry, which gives the stand an interesting look. Opposite is the Main Stand, which again is a modern looking all seated stand that has a capacity of 500 and is covered.

It runs for around half the length of the pitch and sits astride the half way line and like the new East Stand has no supporting pillars, giving a good view of the playing action. Both ends have portions of open terrace and flat standing areas. In the North East corner of the stadium there is a mobile telephone mast, but it has been put to good use, serving also as one of the four floodlight pylons.



Main Stand

Driving to the Ground



Take the M1 to junction 7-8, exit onto A414 toward Saint Albans/ Hatfield that at the roundabout then take the 3rd exit onto Watling Street/ A5183 and follow it towards Borehamwood. Cross two mini roundabouts then at large roundabout turn right (second exit) into Brook Road then take first right after car park for Broughinge Road and the ground is on the left.

Public Transport



You can catch the train to **Elstree and Borehamwood Railway Station** When you come out of the train station, turn right and walk down Borehamwood High Street until you come to McDonalds on your left. Turn left into Brook Road at the Crown Pub and then first right for the ground. The Local **Buses: 107, 292, 398, 602, 606, 656, B76, B77, B78** go by the ground if you do not wish to walk from the station



North Bank



From the North take the train to **Watford Central Railway Station** and take the **306 Sullivan Bus** to opposite St Teresa School beside Tesco and a 3 minute walk to the ground by walking up to the roundabout and taking a right into Shelley Road and then a left at the next roundabout into Brook Street and the ground is on the right after a hundred yards.

Admission

Adults £12 OAP's/Students £8 Under 16's £4

Where to Drink

There are plenty of pubs around Borehamwood for you to drink in but I prefer Oaklands in Studio Way it serves Breakspears and London Pride plus other Real ale and its 16 minutes from the ground just of Elstree Way

Bromley

Ground - The Stadium, Hayes Lane, Bromley BR2 9EF

Telephone - 020 8460 5291 **Capacity**: 6,000 (3,000 seated)

Team Nickname: The Ravens, The Lilywhites

Year Ground Opened: 1938 Pitch Size: 110 x 70 yards

Undersoil Heating: No

Shirt Sponsors: Southwark Metals

Kit Manufacturer: Pendle

First Kit: White Shirt with Black Shorts and black socks Away Kit: Crimson shirts Crimson shorts White socks

Website: www.bromleyfc.co.uk

Programme: £3



Ground Guide

Hayes Lane is an old fashioned football Ground Capacity is around 5,000 with 3,000 of that covered and has seats for 3,000, with big covered stands behind both goals, opposite the main stand, is a high bank of uncovered terracing, quite similar to the High Mead side at Lower Mead. There are two large car parks outside the ground which provide good parking facilities.

Driving to the Ground



M1 take the junction 2, exit onto Great North Way/ A1 toward City London/ Holloway/ N Circular/A406 East, follow the North Circular for the next 5 ½ mile then at the traffic light turn right into Bowers Way / A406 then after just over 8 miles take the A12 exit toward Central London/ Stratford/ Chelmsford/ Romford.

At the roundabout, take the fifth exit onto Eastern Avenue (A12) then continue on and use the Blackwall Tunnel and then at the Texaco Garage at the lights take the (A20/M20 Dover) Sidcup Road as far as Sidcup. Then at the roundabout take the third exit use the A232 Bromley/ Catford to Keston Common, turn right into Baston Road (B265), following it for

about 2 miles as it becomes Hayes Street and then Hayes Lane and the ground is on the right.



South



Leaving the M25 at Junction 4, follow the A21 to Bromley and London, for approximately 4 miles and then fork left onto the A232 Signposted Croydon/ Sutton. At the 2nd set of traffic lights turn right into Baston Road (B265), following it for about 2 miles as it becomes Hayes Street and then Hayes Lane. Bromley FC is on right hand side of road just after a mini roundabout



Main stand

Public Transport & Walking







The nearest station to the ground is **Bromley South Railway Station** but if your train going into London goes via **East Croydon Railway Station** it may be easier to get off there and catch the **119 bus** to the ground (approximate journey time: 40 minutes).



The new Enclosure



From **Bromley South Railway Station** turn left out of the station and then right shortly afterwards into Westmoreland Road, at the traffic lights by the T-junction near the Police Station and the Churchill building. Turn left just after the church into Hayes Road. Take care to follow the road when it bears round to the left rather than ending up in Cameron Road. At the end of Hayes Road turn right into Hayes Lane having first crossed Hayes Lane using the traffic island near the mini-roundabout. The ground is about 200m on your left.

Admission

Adults £15 OAP's/Students £10 Under 16's £5

Where to Drink

The club have their own good Social club on the grounds and accept away fans and the beer and spirits are cheap. Around a 15 minute walk away on Masons Hill is a pub called the Bricklayers Arms. This traditional pub normally has a good mix of home and way supporters.

It offers real ales, food and also has televised live sports. Next door to the Bricklayer is a Bitter End good food and beer straight from source.

Chesterfield

Ground - Proact Stadium, 1866 Sheffield Road, Whittington Moor, Chesterfield, S41 8NZ

Main Telephone No: 01246 209 765

Fax No: 01246 556 799
Capacity: 10,400 (all seated)
Pitch Size: 111 x 71 yards
Year Ground Opened: 2010
Team Nickname: Spireites
Undersoil Heating: No
Shirt Sponsors: Technique
Kit Manufacturer: puma

First Kit: Blue Shirt with White Shorts and blue and white socks

Away Kit: Crimson shirts Crimson shorts crimson socks

Website: www.chesterfield-fc.co.uk

Programme: £3



History Facts & Records

Founded – 1863 (Fourth oldest Football Club)

Years at Today's Ground – 11 years

First Admitted to the Football League - 1899

National League 2022/23

(Founder Member of Division Three North 1921/22 & Division Three 1958/59)

First Official Floodlit Match – October 1967 Saltergate

Highest Attendance – 30,561 v Tottenham Hotspur FA Cup Fifth Round 12/02/1938

Highest Score for - 10-2 v Glossop North End Division Two on 17/01/1903

Highest Against – 1 – 9 v Port Vale Division Two 24/09/1932

Highest Scorer in a Season - 44 Jimmy Cookson in 1925/26

Highest Scorer Overall - 162 Ernest (Ernie) Moss 1968 - 86

Player with most First Team Appearances – 617 David Blakeley from 1948 – 67



Former Grounds

Queens Park Recreation Ground 1863 – 67 Spital Cricket Ground 1867 – 71 Saltergate 1871 – 2011**

Ground Guide

The new ground is around 25 minute walk from the centre of Chesterfield to the Northern part of the town. On one side is the HTM Products Main Stand. This stand has a capacity of 2,902 seats on a single tier, with a glass fronted executive lounge at the rear. While the centre seating of the stand is taken up by the Directors Box, Sponsors and Legends seating areas, with the press seating situated towards the North end wing section. The stand has a ground floor and top level viewing area for disabled supporters and their helpers in the South wing section. At one side of the stand, towards the Karen Child Kop is an unusual looking stadium control tower which extends beyond the touchline.



Opposite is the Spencers Solicitors Community Stand which is similar in appearance, having a curved roof line and a capacity of 3,144 and the television camera gantry is situated in this stand below the roof steelwork. Both ends are similar affairs, both being single tiered, covered and housing just over 2,000 supporters. The only real difference is that the Karen Child Stand has two ground floor level disabled viewing areas as opposed to one in the Rubicon Print Stand.



Outside there are some nice touches too, with the 'wall of fame' from the clubs 'buy a brick scheme', in the South and North West corners and wide pathways that lead through the car park to the turnstile blocks from Sheffield Road. The Away fans are accommodated in the North Stand with additional support if they have a large support in the East Stand the whole ground was thought out well with spacious leg room not the tight space you get at some new grounds.

Driving Directions



Leave the M1 at Junction 29 and take the A617 towards Chesterfield. At the end of the dual carriageway at the edge of the town centre, turn right onto the A61 towards Sheffield. At the first roundabout turn left and the stadium is down on the right. For the main entrance turn right into Sheffield Road and then right again into the Club Car Park. However the club car park is for permit holders only. There is nearby street parking available on side roads off the Sheffield Road I found that Chantrey Road gets you out of the area quicker going home.

Don't use the Tesco store, as the car park is patrolled on matchdays.

Public Transport



Train to **Chesterfield Railway Station** follow the 'Stonegravels Way' footpath and cycle route that leads past the Chesterfield Hotel and up Brewery Street over the dual carriage way. Turn right down the steps and proceed along Infirmary Road past Chesterfield College and straight ahead along Canal Wharf. Where this joins Hazlehurst Lane take a right onto a new footpath which runs alongside the dual carriageway. Go along the footpath which runs along the boundary of the Casa Hotel to immerge at Lockoford Lane where there will be the first sighting of the Proact Stadium. Walk through the underpass past Tesco walk up to the lights turn right cross the road and walk down to the ground.

Admission

Adults £17, OAP/Under 18's £11, Under 16's £7

Where to have a Drink

You will have plenty of choice of pubs like the old ground in the area apart from the Crown doesn't even admit even neutrals. So use The Derby Tup at 387 Sheffield Road Good staff and friendly locals. Fantastic range of beers and all most excellent then got a seat by the roaring real fire which made the whole experience even better. You pass the stadium walk up on to Sheffield Road at it's on the right and only 9 minutes from the ground.

If you wish food then get it at the ground concourse which includes the locally produced Jacksons Pies with their Peppered Steak and Brampton Ale Pie (£3.50) they are mouthwatering, also Steak & Potato Pies (£3.50), the 'Mega Chicken Hot Pot Pie (£4), Sausage Rolls (£3.20), Rollover Cheeseburgers (£3.50), Rollover Burgers (£3.20), Rollover Hot Dogs (£3.20) and plus for the vegetarians Mexican Chilli Bean Pies (£3.20).

Dagenham & Redbridge

Ground - Victoria Road, Dagenham, RM10 7XL

Telephone No: 0208 592 1549

Fax No: 020 8593 7227

Ticket Office: 020 8592 1549 (ext. 21)

Capacity: 6,000 (2,200 Seats)
Pitch Size: 112 x 72 yards
Team Nickname: Daggers

Year Ground Opened: 1917 (Sterling Works FC)

Undersoil Heating: No

Shirt Sponsors: West and Coe

Kit Manufacturer: nike

First Kit: Blue and red Shirt with Blue Shorts and blue and white socks

Away Kit: white shirts White shorts crimson socks

Website: www.daggers.co.uk

Programme: £3



Football Tripper

History Facts & Records

Founded – 1992 (merger of Dagenham FC & Redbridge Forest)

Years at Today's Ground – 60 years (Dagenham FC)

First Admitted to the Football League – 2007

First Official Floodlit Match – Aug 1963 (Dagenham FC)

Highest Attendance – 5,949 v Ipswich Town Third Round FA Cup 05/01/2002

Highest Score for – 8–1 v Woking Football Conference1993–94 season

Highest Against – 0–9 v Hereford United Football Conference 2003–04 season

Highest Scorer in a Season - 27 Danny Shipp in 2001/02

Highest Scorer Overall - 102 Danny Shipp from 1997 - 2004

Player with most First Team Appearances – 545 Anthony (Tony) Roberts 2002 - 2012

Ground Guide

The stadium has been finished with the construction at the Pondfield End (Traditional Builders Stand), which replaced a small open terrace that had been there since 1960. This new all seated stand which was opened during the 2009/10 season, as has room for 1,200 spectators and this is where all the away as to be found. The stand is covered, raised above pitch level and has windshields to either side.

On one side is the Main Stand, which was opened in 2001. Sponsored by Carling, this 800 capacity stand with the team dugouts situated at the front of it. The stand comprises of six rows of seating and has a small executive area at the back of it. The stand, which is free of supporting pillars, is elevated above pitch level which means that supporters have to climb small sets of steps at the front of it, to gain access.



The stand though, only runs for three quarters of the length of the pitch and at one end towards the Traditional Builders Stand, another separate stand exists. This stand which is called the Barking College Family Stand is a small covered, seated stand. It is smaller in height that the Main Stand and contains around 200 seats, with some supporting pillars running along the front of it. Again it is raised above pitch level and is accessed via a small staircase.

The rest of the ground is terracing, with a small open terrace behind one goal and a covered terrace one side. The home end, the Bury Road End (or the Clock End), has a small basic

electric scoreboard situated above it. This area also contains the club shop and Police control box.

The North Terrace, which runs along one side of the pitch, is known affectionately by the Dagenham fans as 'The Sieve' as apparently at one time it was famed for its leaking roof. This old fashioned looking terrace is partly covered to the rear and has a number of supporting pillars. It also has a television gantry perched upon its roof. Unusually the teams emerge from not from the main stand, but from a tunnel located in the new Marcus James Stand at one end of the ground.




Bury Road End

Driving Directions



North:

Leave the M25 at Junction 27 and take the M11 towards London. At the end of the M11 continue onto the A406 towards Docklands (A13) and London City Airport. At the junction with the A13, turn onto this road in the direction of the Dartford Crossing. Then at the junction with the A1306, leave the A13 and join the A1306 towards Dagenham. At the third set of traffic lights turn left just before the McDonalds into Ballards Road and follow this until you reach a roundabout opposite a petrol station. At this roundabout (known as the Bull roundabout) at which you turn left, into Rainham Road. Go up Rainham Road passing Dagenham East tube station on the left and Victoria Road is a quarter of a mile further on, on the same side of the road.



North Stand



South:

Leave the M25 at Junction 31 and take the A13 towards Central London. After approximately 4.6 miles, exit the A13 onto the slip road (signposted Dagenham/ Dagenham East). At the end of the slip road at the double roundabout turn right, then going under the A13. At the T-junction turn left onto the A1306. At the second set of lights turn right onto the B178 (Ballards Road), and follow this until you reach a roundabout opposite a petrol station and then at this roundabout (locally known as the Bull roundabout) at which you turn left, into Rainham Road. Go up Rainham Road passing Dagenham East tube station on the left and Victoria Road is a quarter of a mile further on, on the same side of the road. There is no parking available at the ground itself. However there is plenty of street parking, some of which is available on the main Rainham Road.



Public Transport & Walking



Train to **Dagenham East Underground Station** then turn left as you come out of the station and walk down Rainham Road the ground is clearly sign posted and only five minutes' walk away.

Admission

Adults £19, Concessions £13 Under 16 £11 Under 11 Free

Where to have a Drink

There Social Club at the ground welcomes away supporters and costs 50p to enter. It is fairly basic, but comfortable and shows SKY Sports television. If you are attending a local Derby games against Leyton Orient or Southend then you may be refused entrance to the Social Club at the ground in which case, you're interests will be better served by one of the many local pubs.

The Eastbrook Pub located past Golds Gym on Rainham Road is probably the closest to Victoria Road with other options further away on the tube including The Barking Dog (Barking tube station) and The Lord Denman (Dagenham East). Both pubs are Weatherspoon's which serve good stock of beer.

Dorking Wanderers

Ground - Meadowbank, Mill Lane, Dorking, Surrey RH4 1DX

Telephone: 01306 400151 **Nickname**: The Wanderers

Founded: 1999 (Merged with Dorking FC in 2000)

Capacity: 3,000 (800 Seated)

Undersoil Heating:

First Team Colours: Red and White Shirts Blue Shorts, Red Socks **Second Team Colours:** White Shirts, White Shorts, White Socks

Shirt Sponsors: Stonegate Kit Manufacturer: Vecter

Website: www.Wanderersfc.com

Programme: £3



Ground Guide

After moving from the Westhumble Playing Fields ground they moved to Meadowbank when they merged with Dorking FC (Founded 1880) and added the cockerel to their badge with the Wanderers having gained 12 promotions in 21 years having started in Crawley League in 1999.



The ground is located in a picturesque setting with the tall spire of St Martins Church overlooking the ground from one side, looking out over the other side spectators can enjoy views of the Surrey Hills.

The Main Stand has a capacity of 250 seats located in six rows; this covered all-seated stand is raised slightly above pitch level. Running for around a quarter of the length of the pitch, the stand straddles the halfway line and has windshields to either side and to one side of the stand is a larger club building, which amongst other things contains the social club on the first floor and on the other side of the Main Stand is a small covered standing enclosure.



Opposite on the North Side of the pitch as well at the West End the ground is open to the elements and doesn't have spectator facilities as such, apart from some small flat standing areas, running behind the pitch perimeter fence. The team dugouts are located on this site, leading to a procession of players and club staff at half and full time as the dressing rooms are located on the other side of the ground. Behind these dugouts is a small electronic scoreboard

The East End was largely open but during the Summer of 2020 two new stands were erected at that end. These include a 272 seat Family Stand, which is covered and a 670 capacity open terrace, which the Club has christened 'The Bank'. Behind this end is a wooden clad building that contains a cafe and children's indoor play area. The teams come out on to the pitch from the dressing rooms located near the South- East corner of the stadium. Around the ground constructed above the perimeter fence are wired panels that are to try and prevent balls being kicked out of the stadium, this is particularly needed on the North and West sides of the ground where it is overlooked by houses.

Driving to the Ground



Leaving the M25 at Junction 9, follow the A243/24 and at the roundabout take the third exit on to the A243 and at the next take the second exit onto the Leatherhead By-pass straight on at the next roundabout and then second exit at the next roundabout on to the A24 and at Boxhill railway station roundabout go straight and then taske the next exit of the A24 and then take the fourth exit onto the A24 and the entrance to the ground is on the left after 100 yards



Public Transport



Train to **Dorking Deepdene Railway Station** walk across the road turn right and take the first right down London Road then second right down Rothes Road walk all way round it becomes Ansell Road and at the end you should have Nationwide building Society in front of you then take a right then first right up Mill Lane where the road bends take a slight right up to the ground.

Admission

£12 for Adults,

£9 for Concessions and under 16's enter free

Where to Get a drink

There is outside Fan Zone bar next to the Main Stand that it is contained within a wooden chalet type building and has a number of tables and seats. Apart from bottles of beer, plus wines and spirits, it also offers a number of draught drinks at around £4 a pint including;

London Pride, Fosters, Guinness and Stowford Press and you are also allowed to smoke in this outdoor bar area.

The Meadowbank ground is only a few minutes' walk from Dorking High Street where there are a number of pubs to be found with the closest is the Surrey Yeoman on the High Street along with the Red Bar, just off the High Street on Dene Street. Whilst towards the other end of the High Street, bearing left onto South Street are the Bulls Head and Spotted Dog

Eastleigh

Ground - Silverlake Stadium Ten Acres Stoneham Lane Eastleigh Hampshire SO50 9HT

Telephone - 02380 613 361 **Capacity** - 5,500 (3,200 seated)

Nickname - The Spitfires

Ground Opened – 1957 (Swaythling Athletic FC)

Pitch Size: 111 x 75 yards Undersoil Heating: No Shirt Sponsors: Ultima Kit Manufacturer: macron

First Kit: Blue Shirt with White Shorts and blue and white socks

Away Kit: white shirts White shorts blue socks

Website: www.eastlieghfc.co.uk

Programme: £2



Ground Guide

The club have played at the Silverlake Stadium since 1957 this was previously known as Ten Acres and later the Sparshatts Stadium, it has a capacity of 5,500.



Main Stand

To the right of this, behind the goal is the Silverlake Stand and in 2006, the roof was widened to cover the whole length of the stand, and 150 seats were added to the middle. Like the Grandstand, there is uncovered each side.



South Stand

A more substantial covered all seated stand has been built at the South End. The Mackoy Community Stand has a capacity of 2,290 replacing the small terrace and the East covered terrace which was purchased from Exeter RFC

Opposite the grandstand is the Premier Telecom stand and until 2006, this was just uncovered terracing backing into a hedge. During the summer of 2006, a metal back and roof were added, along with an electronic scoreboard on the roof. Opposite the Silverlake Stand, behind the other goal is the Clubhouse End.

Driving to the Ground



From junction 13 of M3, turn right into Leigh Road, turn right at Holiday Inn, at mini roundabout take second exit, at the next mini roundabout take second exit, then next mini roundabout take first exit. Then take the first turning right (signposted) the ground is 200 metres on the left.



East Terrace Hampshire wanderer



From the M27 exit at junction 5 and take 1st exit (from the west) or 3rd exit (from the east) at roundabout into Stoneham Lane. You have to pass the ground and the road for the ground on your left, carrying on to the mini roundabout, turning back on the way you came and then turning right into the road some 150 yards away which you couldn't turn down in the first place (strange I know!). The ground is down this lane on the left. Car parking at the ground is free.

Public Transport



Train to **Southampton Parkway Railway Station** over the foot bridge then its straight across the car park into Wide Lane pass the cricket ground along turn right at the first roundabout then walk up the road but there is no pathway (so at night games get a taxi) and at the next roundabout cross over turn right and go through the bushes the ground is in front of you.



Clubhouse End

Admission

Adults £17 OAP's/Students £10 Under 16's £4

Where to Drink

The Cricketers Arms at 234 Chestnut Avenue North is only five minutes away from the ground and good food as well as beers and wine served there is the Concord club but that is to posh and the prices would make your wallet have a heart attack.

FC Halifax Town

Ground - The Shay Stadium, off Shaw Hill, Halifax, HX1 2YT

Telephone: - 01422 341222 Capacity: 10,561 (Seats 5,830) Team Nickname: The Shaymen Year Ground Opened: 1921 Pitch Size: 110 x76 yards Undersoil Heating: No

Shirt Sponsors: Halifax bathrooms

Kit Manufacturer: Adidas

First Kit: Midnight Blue Shirt with Blue Shorts and blue socks **Away Kit**: Orange & Blue shirts Blue shorts Orange socks

Website: www.fchalifaxtown.com

Programme: £3



Ground Guide

The ground has a capacity of 10,561 with the ground having seating for 5,830 in the three stands and the one end being a standing covered enclosure and has a good club shop

On one side are new Main (East) Stand and this single tiered, covered, seated stand, opening in 2010. The stand has a capacity of 3,500 and has some corporate hospitality boxes located at the back of it. There are windshields to either side and has a large area for wheelchair supporters being incorporated half way up on one side. The stand disappointingly has a shallow angle, meaning that spectators seated at the back of the Stand are situated quite far away from the playing action.



North Stand

Opposite is the covered all seated Skircoat Stand which has a line of supporting pillars than run across the front of the stand. It doesn't run the full length of the pitch and so has grassy banks to either side. There are also a number of large trees that can be seen on the hill behind it, giving the ground a rural feel. Both ends are good sized covered terraces, both of which were built in the late 1990's.



Skircoat Stand

Driving Directions



Take the M62 to junction 24, head towards Halifax on A629 and to the Town Centre. At the main roundabout follow the signs for A629 into Orange Street then follow the signs for Huddersfield up the hill into Cow Green and follow the road past the Victoria Theatre ground to HSS tools then at the traffic lights take a right Shaw Hill then at the T Junction take a left and just before the flats the entrance to the ground car park is on the left.

Public Transport & Walking



This is a nine minute walk from **Halifax Railway Station**. Come out of the main entrance and through the car park, turn second left and into South Parade walk straight on at the crossroads into Shay Hill and the ground is on your right just after the bend at the sign of the Weavers turn up the path to the ground.



Main and South Stand

Admission

Adults £17 Over 65's/Students £10 Under 16's £2

Where to Drink

The Three Pigeons Pub sells good beer and is only a few minutes' walk away from the stadium' and pub which is on Sun Fold Road is listed in the CAMRA Good Beer Guide.

Further up from the Three Pigeons is the Pump Room is friendly to away supporters'. Otherwise the ground is in easy walking distance of the town centre where there are plenty of pubs to be found. There are also plenty of pubs in the centre of the Town for neutral and away supporters.

Gateshead

Ground - Gateshead International Stadium, Neilson Road, Gateshead, NE10 0EF

Main Telephone No: 0191 478 3883

Fax No: 0191 440 0404 **Capacity:** 11,800

Team Nickname: The Tynesiders or The Head

Year Ground Opened: 1955

Pitch Size: 100 x 68 yards **Undersoil Heating**: No

Shirt Sponsors: Gateshead Central Taxis & Jos

Kit Manufacturer: Puma

First Kit: White Shirt with Black Shorts and black and white socks

Away Kit: sky blue shirts sky blue shorts crimson socks

Website: www.Gateshead-fc.com

Programme: £3

Ground Guide

The 11,800 capacity all-seater International Stadium is located in the east of Gateshead it is primarily an athletics stadium until recently the only covered accommodation was in the Tyne & Wear Main Stand but a roof was constructed on the adjacent East End which has a capacity of 4,000. Behind both goals remain open and are unused on match days, the stadium, which has a bowl-like effect, has a playing surface surrounded by international standard athletics track like some European Grounds.



South Stand

The Tyne & Wear Main Stand on the west side is a large all seated covered stand, which has a capacity of 3,227. The angle of the stand is quite steep and some distance from the pitch, the sight lines are very good. On one side of the Tyne & Wear Stand there is a covered Press Box while a new building was added to the south end of the stand and this incorporates a new stadium entrance, large cafe/bar area and, upstairs, new corporate board room facilities as well as Gym and Athletic facilities.



The location of away supporters is depending on the size of the away support. If they have a big support then they are housed in the East Stand for smaller supports then they are usually housed in North End of the Tyne & Wear Main Stand.



Tyne & Wear Stand

Driving to the Ground



On the A1 (M1) at Junction 65, take Sliproad for the A194 (M) towards South Shields. At the end of the A194 (M) at the roundabout take a left and take the A184 towards Gateshead. At the next roundabout follow the signs for A184 the stadium is situated on the right hand side so at the lights turn right into Nelson Road and left into the parking area.



East Stand

Public Transport



Train to **Newcastle Central Railway Station** then walk down to the Metro and take it to the **Gateshead Stadium Metro Stop** come out of the station and turn right across the bridge and up St James Road, then turn right at the end of the road into Park Road walk down Park Road cross the road by the footbridge and when you past Speedy Cars turn left and the stadium is down the lane signposted.

Admission

Adults: £14 Concessions: £9 Under 16's £2

Where to Drink

The best place to have a pint is at Newcastle Station before getting the metro to the ground as there is a bar at the ground but they don't allow neutrals or away in.

Maidenhead United

Ground - York Road Maidenhead SL6 1SF

Telephone - 01628 636 314 Capacity: 4,550 (Seated 500) Team Nickname: The Magpies

Pitch Size: 112 x 75 m

Year Ground Opened: 1871 **Shirt Sponsors**: Utility alliance


Kit Manufacturer: BLK

First Kit: Black & White Shirt with black Shorts and blue and white socks

Away Kit: Orange & white shirts White shorts Orange socks

Website: www.maidenheadunited.co.uk

Programme: £2



Ground Guide

The main Stand is surrounded by trees and borders the railway with the main stand. This stand, which is known as the Railway Stand, is comprised of seven rows of seating and has a capacity of 550. The Bell Street end of the ground is a simply covered terrace which is split into two separate sections. It is quite eye-catching as 'Maidenhead United FC' has been painted onto the back wall of the terrace in large black and white letters. Opposite at the other end is the smaller East Terrace that does have some cover towards its middle. The other side of the ground which is small open terrace and the team dugouts

Driving to the Ground



Take the M6 to just after Junction 5 and merge on to the M42 At junction 3A, exit onto M40 toward London/ Warwick/ Stratford, then at junction 4, take the A404 exit to High Wycombe/ Marlow/ Maidenhead, at the roundabout, take the second exit onto A404 At the roundabout, take the second exit onto Marlow Rd/A308 and continue to follow A308 down Gringer Hill and on into Marlow Road and at the roundabout go straight on at the lights just before the Odeon cinema.



Bell Street End

Turn left into Broadway and park the car there. Come out of the car park walk through the shopping centre and turn left go past the Greyhound Pub when you get to the Honeypot Arms pub turn right and walk down York Road the ground is on the right, down the lane just before the Bowling Green

There is no parking at the ground or surrounding streets so use the following Stafferton Way, Grove Road, West Street or The Broadway Car Parks in the area.



Main Stand

Public Transport & Walking



The ground is a five minute walk away from the **Maidenhead Railway Station** when you come out of the station turn left and walk up King Street past the clock tower till you get to the Bell pub there cross the road and turn right into Queens Road when you get to the Honeypot Arms pub turn right and walk down York Road the ground is on the right, down the lane just before the Bowling Green. Those coming from the station should take the first right into Bell Street and use the turnstile in Bell Street for segregated games.



Bowling End/ York Road

Admission

Adults £17 OAP's/Students £11 Under 16's £2

Programme

£2.00

Where to Drink

The Honeypot Arms at 81 Queen St, and The greyhound Pub at 86 Queen Street are one minute walk from the ground or the Bear at 1 High Street which is a three minute walk from the ground all well maintained with good food and The Greyhound and The Bear both in the CAMRA guide for real ale.

Maidstone United

Ground - The Gallagher Stadium James Whatman Way Maidstone Kent ME14 1LQ

Telephone: 01622 753817

Fax: 01622 753818 Nickname: The Stones

Founded – 1887 (Maidstone Invicta) reformed 1992

Ground Capacity: 4,200 (800 Seated)

Undersoil Heating: No

First Team Colours: Gold Shirts, Black Shorts, Gold and Black Socks

Second Team Colours: Navy Blue Shirts, Navy Blue Shorts, Navy Blue Socks

Shirt Sponsors: Brittlite **Kit Manufacturer:** Hummel

Website: www.Maidstoneunitedfc.com

Programme: £3

Ground Guide

After an absence of 24 years, Maidstone United finally returned home to the brand new 2,226 capacity Gallagher Stadium. It is a fantastic new build, located close to the town centre and with excellent transport links and since been upgraded to 4,200 with 800 Seats with extension of the main stand



The ground is set in a valley, with the steep main stand spanning 1/3 of the length of the pitch but offering excellent views. Behind each goal is a small covered terrace whilst the rest of the ground is concrete pathways. The Spitfire Lounge in the corner of the ground is the main clubhouse and has plenty of room.

Driving to the Ground



North & West

Take the M25 to Junction 5 then keep in the right hand lane onto the M26 and then continue onto the M20 then exit at junction 6 and at the roundabout take the third exit and at the running Horse roundabout take the second exit onto the A229 go through the next roundabout and at the second roundabout take the third exit.



North & East

Take the M25 to Junction 2 onto the M2/A2 and come of at Junction 3 and at the roundabout take the third exit and at the next roundabout take the first exit onto the A229 go through the next roundabout and at the second roundabout take the third exit.

The ground is on your right hand side as you reach first major roundabout. Parking at ground is for pass holders only. There is ample room at Pay and Display opposite Maidstone East station.

Public Transport and Walking



10 minutes

Train to **Maidstone East Railway Station** you can walk up Station Road and turn left on to Week Street and at the first roundabout take the first left and at the next roundabout walk straight on and then take first left and walk the few yards to the ground.



16 minutes

Train to **Maidstone Barracks Rail Station** it's a 16 minutes walk to the ground walk up to the main road take a right then walk up to the LA Fitness sign and walk through the bridge and down the Medway River then cross the bridge walk back down the river and within 100 yards you are at the ground.

Admission

£16 for Adults, £7 Concessions, 11-16 years olds £4 and free under 11 There is a £1 charge to sit in the stand.

Where to Drink

There is a large supporters club at the stadium itself (located next to the main entrance) called the Spitfire Lounge which welcomes visiting supporters. This also has the benefit of having BT and Sky Sports Sports to view the early kick offs. On Sandling Road (just off the main roundabout by the stadium) is the Flower Pot pub

The Gallagher Stadium is only a ten-minute walk away from the town centre, where there are plenty of pubs to be found, including Waterstones on Waterside. The closest of these is the Society Rooms on Week Street (near Maidstone East Railway Station)

Nott's County

Ground - Meadow Lane, Nottingham, NG2 3HJ

Main Telephone No: 0115 952 9000

Fax No: 0115 955 3994

Ticket Office: 0115 955 7204 Capacity: 20,300 (all seated) Pitch Size: 114 x 76 yards Club Nickname: The Magpies Year Ground Opened: 1910

Undersoil Heating: No Shirt Sponsors: Utilita Kit Manufacturer: Puma

First Kit: Black & White Shirt with black Shorts and black and white socks

Away Kit: Blue shirts Blue shorts black and White socks

Website: www.nottscountyfc.co.uk

Programme: £3



History Facts & Records

Founded – 1862 (Nottinghamshire County Football Club)

Years at Today's Ground – 104 years

First Admitted to the Football League – 1888 Founding Member

First Official Floodlit Match – March 1953

Highest Attendance – 47,310 v York City, FA Cup 6th Round, 12 March 1955

Highest Score for - 15-0 v Rotherham Town, FA Cup 1st Round, 24 October 1885, v

Bashford United FA Cup 1st Round 15 October 1886

Highest Against – 1-9 v Aston Villa Division One 29/09/1889, v Blackburn rovers Division

One 16/11/1889 & v Portsmouth Division Two 09/04/1927

Highest Scorer in a Season - Tom Keetley, 39, Division Three South in 1930-31

Highest Scorer Overall - Les Bradd, 125, from 1967–78

Player with most First Team Appearances – Albert Iremonger, 564, 1904–26

Former Grounds

Park Hollow (1862 – 64) The Meadows Cricket Ground (1864 – 77) (1878 – 80) Trent Bridge (1877/78) Castle Cricket Ground (1880 – 83) Trent Bridge (1883 – 1910)



Three of their former grounds The Meadows, Trent Bridge and Castle Cricket ground (Notts forest FC) and todays Meadow Ground

Ground Guide

During the early 1990's the ground was completely rebuilt, creating an attractive all seater stadium on three sides before a fourth was but in the late nuaghties. Although the ground comprises four separate stands both sides are single tiered stands.



This is the Main Stand named after Derek Pavis which is the largest of the four stands containing the Directors opposite is the Jimmy Sirrel Stand and is named after the longest serving and in Magpies fans eyes there greatest manger in the modern Era which has a gable on its roof reminiscent of those old grounds, where they were once a common sight and the away fans up to 2,000 are placed in the corner next to the Family Stand.

At one end is the large Kop Stand, which can house up to 5,400 supporters. Again this is a newish stand with excellent facilities. The other end is the smaller, covered Family Stand. This stand has one sizeable solitary supporting pillar, (although a structural point this bad design flaw in the stand) this can affect your view as it is situated right at the front of the stand in the middle. This stand also has a small electric scoreboard on its roof.



Jimmy Sirrel Stand

Driving Directions



Leave the M1 at Junction 26 and take the A610 towards Nottingham and then signs for Stapleford and Nottingham and at the roundabout take the first exit and follow the road to the City Centre in Nottingham at the Upper Parliament roundabout take second exit and follow the sign for the station into Maid Marian Way and keep in the left lane after St Nicholas church then at the roundabout take the second exit onto London Road and then after the railway bridge take the second left into County Lane with the ground on your right.



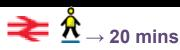
Kop End Stand



South

Leave the M1 at Junction 24 and take the third exit at the roundabout onto the A453 towards Nottingham. Then take the junction for Nottingham Derby and Grantham and take the second exit on to the A52 and then at the next take sign towards Grantham and at the first exit on the A52 then take the first exit onto the A60 into Nottingham. Cross over the Trent Bridge and take a right then second left into County Road the ground is on the left.

Public Transport



The ground is 20 minutes from **Nottingham Railway Station**. As you come out of the main station entrance, turn left into Queens Road and then left again into London Road. Then turn left up County Road on match days for you neutrals.



Family Stand

Admission

Jimmy Sirrel Stand:

Adults £20, Concessions £10, Under 16's £6

Where to have a Drink

Turn up County road for a pint at the Meadows Notts County Social club (cheap booze) on match days for you neutrals no colours please. The Nottingham Rowing Club beside the City Ground welcomes all away fans and neutrals for a small fee but its only 400 yards from the ground.

If you want a pub in the centre of Town then the Company Inn just of Canal Street at Castle Wharf there is always good food and a section of real ale just come out of the station turn left walk up Carrington road then take a left walk down the canal take the bridge and walk up to the pub.

Ye Olde Trip To Jerusalem pub in Brewhouse Yard Castle Road, is one of England's oldest pubs Great little old pub nice good food the staff very helpful dinner is really nice and lots to see while you're there and it as a good selection of beers and wines.

Oldham Athletic

Ground - Boundary Park, Sheepfoot Lane Oldham, OL1 2PA

Main Telephone No: 0871 226 2235

Fax No: 0871 226 1715
Ticket Office: 0871 226 1653
Capacity: 10,638 (all seated)
Pitch Size: 106 x 72 yards
Team Nickname: The Latics
Year Ground Opened: 1906
Undersoil Heating: No

Shirt Sponsors: PFE Express Kit Manufacturer: Sondico Website: oldhamathletic.co.uk

Programme: £3.00



History Facts & Records

Founded - 1895

Years at Today's Ground - 121 years

First Admitted to the Football League – 1907

First Official Floodlit Match – October 1961

Highest Attendance – 47,671 v Sheffield Wednesday FA Cup, Round Four 25 January 1930

Highest Score for – 11–0 v Southport, Division 4, 26 December 1962

Highest Against - 4-13 v Tranmere Rovers, Division 3 (North), 26 December 1935

Highest Scorer in a Season – 33 Tom Davis, Division 3 (North), 1936–37

Highest Scorer Overall - 141 Roger Palmer, from 1980-1994

Player with most First Team Appearances – 525 Ian Wood, from 1966–1980

Former Names

Pine Villa 1895 - 99

Former Grounds

Pine Mills 1895 - 99

Colours







Home

Away

Alternative

Ground Guide

The ground is comprised of the new Broadway Stand which has a capacity of 2,500 and will also have a health and fitness suite, supporters' bar and event facilities. At one end is the comparatively new Rochdale Road End, a single tiered covered stand with an electric scoreboard on its roof. Part of this stand is given to away supporters where up to 3,000 can be accommodated.

Away fans are housed in the Chaddy Road End at one end of the ground. This stand has a capacity of around 1,600 fans and this is the opposite end to where the away fans have been housed for many years and has caused some upset with some Oldham fan, as this was always seen as the traditional 'Home' end.

The North Stand is the new part of home end which holds 3,000 fans and the facilities in this modern stand are fairly good, as are the acoustics. If you get chance, make sure to try one of the pies; Cottage, Steak & Pepper, plus Cheese & Potato (all £2.80).

For away fans take a pint The Clayton Green pub is two hundred yards from the corner of the Main Stand and the Chaddy End, on Sheepfoot Lane you'll find pub food as it should be with our everyday great value menu. You will need a drink if you have walked it from Block End or Oldham Werneth stations.



Vernon and George Hill Stands

This used to have a paddock terracing in front, but has since been filled with seating. There is still some old unused terracing on the right side of this stand. The ground also benefits from four large traditional floodlight pylons.



Jimmy Fizzell Stand

Driving Directions



Leave the M62 at Junction 20 and take the A627 (M) towards Oldham. Take the second exit off the A627 (M) following the signs for Royton (A663). At the top of the slip road you will find a large roundabout. Turn left at the roundabout onto Broadway towards Royton (speed cameras on this stretch). Take the next right hand turn into Carlton Avenue which will take you up to the large Club car park, situated behind the Broadway Stand. The cost of the car park is for cars £5 and minibus £10.



North Stand



Take the train to **Manchester Piccadilly Railway Station** and walk over to the Metro Centre and take the Yellow Line for Bury to Victoria Metro Station then take the **Pink Link** for Rochdale and take it to **Oldham King Street** Metro Stop and then take a left and walk down King Street to just before the Mecca Bingo hall and there take the **First in Manchester 409 bus** to Royal Oldham Hospital then take the first left into Sheepfoot Lane and the ground is 500 yards up on the right.



Take the train **Manchester Victoria Railway Station** and then take the **Pink Link** for Rochdale and take it to **Oldham King Street** Metro Stop and then take a left and walk down King Street to just before the Mecca Bingo hall and there take the **First in Manchester 409**

bus to Royal Oldham Hospital then take the first left into Sheepfoot Lane and the ground is 500 yards up on the right.

Admission

Rochdale Road End:

Adults £20, OAP's £10 Under 16's £5

Scunthorpe United

Ground - Glanford Park, Doncaster Road, Scunthorpe, DN15 8TD

Main Telephone No: 0871 221 1899

Fax No: 01724 857 986

Capacity: 9,183

Pitch Size: 111 x 73 yards Team Nickname: The Iron Year Ground Opened: 1988 Undersoil Heating: No

Shirt Sponsors: Utilta Rainham Steel

Kit Manufacturer: fbt

Website: www.scunthorpe-united.co.uk

Programme: £3.00



History Facts & Records

Founded – 1899 (Scunthorpe FC)

Years at Today's Ground - 30 years

First Admitted to the Football League – 1950

First Official Floodlit Match - October 1957

Highest Attendance - 23,935 v Portsmouth, FA Cup 4th rd. 30 January 1954

Highest Score for - 9-0 Boston United FA Cup First Round 21/11/1953

Highest Against - 0-8 v Carlisle United, Division 3 (North) 25 November 1952

Highest Scorer in a Season - 31 Barry Thomas in 1961/62

Highest Scorer Overall - 110 Steve Cammack from 1979 - 81

Player with most First Team Appearances - 791 Jack Brownsword 1950 - 65

Former Names

Scunthorpe FC (merged in 1910 with Lindsey United)

Former Grounds

Old Show Ground (1899 - 1988) **

Colours







Away



Alternative

Ground Guide

The club moved from the Old Show Ground in Doncaster Road to Glanford Road as it was impossible on their finances to rebuild their old ground which they sold to Sainsbury



Glanford Park was the first new league football ground to be built since the Second World War. It was built to a budge in 1988 with all four stands being of equal height and similar in appearance. The ground is totally enclosed, although the corners are not used for spectators. The home end is terracing, whilst the other three sides of the ground are all seated.



Away fans are housed in the South Stand at one end. This is all seated and can house 1,700 supporters and if demand requires it, then extra seats can be made available in the south corner of the West Stand. The main downside is the many supporting pillars running

along the front of the stands that may impede your view. There is a small electric scoreboard suspended below the roof of the South Stand.

Whilst Glanford Park is fully enclosed, there aren't actually any corner seats, so although you could argue it was slightly pointless, it does actually serve to help the match day atmosphere. Combined with a boxy-roof which appears to hang rather low, the noise generated by both sets of fans during the match is retained well inside the ground.



Whitegates Stand

First opened in 1988s perhaps before the advent of the modern, post-Hillsborough stadium, the one drawback of Scunthorpe's stadium is that there is an over-reliance on beams to support the roof which can restrict some views inside the ground. However the atmosphere more than makes up for this but they may move to a new ground for the 2016/17 season and is only one mile from Glanford.

For away fans **The Honest Lawyer** on Oswald Road is well worth a visit it has been listed in the CAMRA Good Beer Guide and has a number of beers on offer. Also on Oswald Road are the **Blue Bell** which is a Weatherspoons outlet Large, roomy, huge selection of real ales, fairly nice crowd Food quite good and the beers excellent what we tried Pleasant beer garden at rear looks over a large car park with Raised area in pub very good for eating. Well worth a visit.

Driving Directions



North West

Take the M62 and leave at Junction 35 onto the M18 then take the exit for M180 and follow the signs for Scunthorpe and leave the M180 at Junction 3 and take the M181 for Scunthorpe. At the end of this motorway, you will see the ground on your right. At the

Frodingham Grange roundabout take the third exit into Doncaster Road then take the second exit at the next roundabout into the large car park at the ground, which costs £3 for cars.



North East

Take the A1 down to the M62 and join it at Junction 12A and follow the above directions.



South

Take the M1 and then take the sign for Doncaster & Hull onto the M18 then at Junction 5 take the sign for Hull Airport/Scunthorpe and at the roundabout take the third exit onto the M181 and leave the M180 at Junction 3 and take the M181 for Scunthorpe. At the end of this motorway, you will see the ground on your right. At the Frodingham Grange roundabout take the third exit into Doncaster Road then take the second exit at the next roundabout into the large car park at the ground, which costs £3 for cars.



Britcon Stand



The irons ground is a nice welcoming park and from **Scunthorpe Railway Station** Turn left out of the station walk over to the corner of Dunstall Street and the High Street and take the **Stagecoach East Midlands 31 bus** to outside the retail Park at Tesco and its four minutes'

walk to the ground. You walk back to the roundabout then follow the road to the next roundabout and walk straight on the ground is 500 yards in front of you



You can also travel to **Althorpe Railway Station** walk three minutes opposite the station and take **Hornsby 35 bus** to Gallagher Retail Park and it's a five minutes walk to the ground. You walk back to the roundabout then follow the road to the next roundabout and walk straight on the ground is 500 yards in front of you

Admission

South Stand

Adults £23 (£22), Over 60's/Under 21's £16 (£15), Under 16's £6 (£5)

Solihull Moors

Ground - Damson Park, Damson Parkway, Solihull, B91 2PP

Telephone No: 0121 705 6770 Capacity: 3,050 (Seats 280) Team Nickname: Moors Year Ground Opened: 1999 Pitch Size: 114 x 76 yards Undersoil Heating: No

Shirt Sponsors: John Shephard

Kit Manufacturer: SS

First Kit: Blue Shirt with blue Shorts and blue and yellow socks

Away Kit: Red shirts Red shorts black and Red socks

Website: www.solihullmoorsfc.co.uk

Programme: £2



Ground Guide

The ground has a capacity of 3,050 with the ground having seating for 280 in the main stand in the last couple of seasons albeit partly with temporary structures. At the DrainTech End of the ground, a small covered terrace was put in place at the end of 2016.

Although it is only seven steps high, it does run for the full width of the pitch and has a capacity of around 1,000 and if segregation is in place then this end is given to away supporters.

The Main Stand in effect is some seating located in front of the Social Club building, which also houses the team dressing rooms and has the team dugouts located out front. Above the seating areas, there has been constructed a viewing platform for club officials and sponsors, which gives it a strange look and in 2017 an additional bank of open seating was put in place on this Main Stand side towards the DrainTech End.



DrainTech End

At the Damson Lane End of the ground is a small covered terrace, called the TC Cars Stand, it is known to the local fans as the 'Shed End'. The remaining side of the ground is mostly open to the elements and is known as the Airport side. In fact, you can see one of the nearby Birmingham Airport Conning Towers in the distance behind it. On one side is a small covered temporary seated stand, which was erected before the start of the 2016/17 season. In 2019 two additional blocks of seating comprising over 1,000 seats, albeit uncovered, were also installed on this side of the ground.



Main Stand

Driving Directions



Take the M6 to just past Junction 5 and merged onto the M42, then take the M42 to junction 6 and at the roundabout, take the fifth exit onto the A45 ramp to Birmingham/ Birmingham International Airport after approximate 1.5 miles take the left filter lane at the traffic lights for Land Rover and Damson Wood onto Damson Parkway the ground is on the right just before the lights for Land Rover.

Public Transport & Walking



From **Solihull Rail Station** take the approach road turn left and then at the roundabout take the second left into Lode Lane then first right at the roundabout into Warwick Road, turn left at filter traffic lights leaving Warwick Road into Hampton Lane.

Crossover next set of traffic lights and continue straight on along Damson Parkway. Go past BUPA Parkway Hospital and follow for just over 1 mile to the roundabout at Land Rover Works. Turn right at the roundabout and the ground entrance is 100 yards on your left. This is just under a mile walk and can be done in 18 mins.



TC Cars End

Admission

Adults £17 Over 65's/Students £11 Under 16's £4

Where to Drink

The Social club is the best place to drink you can even leave the ground and get a pint at half time then go back in and watch the second half.

Southend United

Ground - Roots Hall, Victoria Avenue, Southend-On-Sea, SS2 6NQ

Main Telephone No: 01702 304050

Fax No: 01702 304124

Ticket Office: 08444 770077 Capacity: 12,392 (all seated)

Pitch Size: 110 x 74 yards

Team Nickname: The Shrimpers

Year Ground Opened: 1900 (Victoria Avenue Ground)

Undersoil Heating: No

Shirt Sponsors: Prostate Cancer UK

Kit Manufacturer: Nike

Website: www.southendunited.co.uk

Programme: £3.00



History Facts & Records

Founded – 1906

Years at Today's Ground - 63 years

First Admitted to the Football League – 1920 Founder Member of Division Three and Division Three South 1921/22

First Official Floodlit Match – July 1959

Highest Attendance - 31,033 v Liverpool, FA Cup, 10 January 1979

Highest Score for – 10–1 v Golders Green, FA Cup Round One, 24/11/1934; 10–1 v Brentwood, FA Cup Round Two 7/12/1968; 10–1 v Aldershot, Football League Trophy, Preliminary Sectional Round 6/11/1990

Highest Against – 1-11 v Northampton Town Southern League Division One 30/12/1909 **Highest Scorer in a Season** – 31 Jim Shankly in 1928/29, Jim Hollis in 1954/55 and Samuel (Sammy) McIlroy 1957/58

Highest Scorer Overall – 135 Roy Hollis from 1954–1960

Player with most First Team Appearances - 506 Alan Moody from 1972-1984

Former Grounds

Victoria Road Ground (Old Roots Hall) (1906 – 14) Kursaal (1914 – 1950) Southend Stadium 1950 – 55

Colours



Ground Guide

The East stand is the main stand at Roots Hall, running along one side of the pitch. Originally designed as a section of seating with paddocks of terracing below, it was converted to an all seater stand in the 1990s. The stand also contains executive boxes and, in the back, the Club offices. The dugouts are cut into the stand, covered by the main roof. The stand was originally much smaller and evidence of its extension along the touchline can be seen in the density of moss on the roof.



East Stand & North Stand

Originally a 72-step terrace, financial troubles in the mid-1990s saw the old terrace reduced dramatically before being replaced by a significantly smaller two-tier stand. The bottom tier forms part of the family enclosure, alongside part of the West Stand.



South Stand

The West was also formerly a terrace, though it was converted into a stand by bolting seat onto the existing structure, reducing the total capacity to 3,337. Originally the terrace only ran the length of the touch-line but when the ground was improved in the 1990s the north-west corner was filled-in. This section is sometimes used for away supporters, depending on demand. The roof has a unique double-barrelled construction, originally the stand's cover was set back from the pitch, and when the Club constructed cover for the front section of the old terrace they built another identical span. A small section of the West Stand has been designated as the family stand, and Block W (at the North end of the stand) houses the 'Blue Voice' singing section.

The North Stand, also known as the North Bank, is another converted terrace. The roof has a semi-circular 'barrel' shape, similar to the West Stand's original roof, with a scoreboard in the centre. Part of the North Stand is designated for up to 1,200 away supporters, but if necessary the whole stand can be allocated to bring the allocation up to around 2,000.

For the away fans The Railway Tavern on East Street in Prittlewell is 100 yards from the station just walk up the station approach and onto East Street ideally placed next to the railway station then the Tavern does good ale, a big bar split into two with plenty of space. Landlord was helpful and chatty and the staff well attended. I'd recommend a stop off. Roots Hall is served by four bars around the ground in addition to the West Stand Bar which can be accessed through turnstiles 21-26.

Driving Directions



From M25 take Junction 29 and follow the A127 to Southend. Continue towards the town centre, through the lights near to the Bell Pub. At the next roundabout turn right take the third exit into Victoria Avenue. The ground is on the right just past the next traffic lights. If you turn right into Fairfax Drive as you reach the ground, this will put you behind the away end where there is plenty of street parking to be found. Otherwise there is a car park at the ground, or there is the Southend High School on Prittlewell Chase which is the first right as you come down Fairfax Drive and 100 yards on the right also offers car parking for £5 per car.



West Stand

Public Transport



Train to **Prittlewell Railway Station**, about a five minute walk away. As you exit the station turn right into East Street, you will then come to a crossroads with traffic lights. On your right is the 'Fish House, turn right past the church cross the road then walk 100 yards and the ground is tucked away on your left.

Admission

Adults £17, Senior Citizens £12, Under 21's/Students £10, Under 16's £10,

Under 8's £5

Torquay United

Ground - Plainmoor, Maham Road Torquay, Devon, TQ1 3PS

Main Telephone No: 01803 328 666

Fax No: 01803 323 976
Capacity: 6,500 (Seats 2,950)
Team Nickname: The Gulls
Year Ground Opened: 1921
Pitch Size: 114 x 76 yards
Undersoil Heating: No
Shirt Sponsors: 1899

First Kit: yellow Shirt with Blue Shorts and Blue socks

Away Kit: White shirts Black shorts blue socks

Website: www.torquayunited.com

Programme: £3

Kit Manufacturer: nike



Ground Guide

The new stand which was opened in July 2012 has a capacity of 1,750 and called Bristow's Bench after a former Director of the Club, the stand also includes new dressing rooms, disabled facilities and a new press box. It is a fairly simple looking affair, although it has

windshields to either side situated below an elevated roof. The stand is raised above pitch level meaning that spectators have to climb a small staircase to enter it.



Main Stand (Bristow Bench)

Opposite is a small covered terrace, called the Thatchers Popular Cider Terrace. It looks slightly odd, having a large television gantry perched on its roof. At one end is the Yelverton Properties Family Stand, covered all seater stand that has a capacity of 1,200. Differing from other clubs, the Directors Box is situated in this stand, rather than being on one side of the pitch.

The other end is the Marsh Toyota Away Terrace built in 2000 to replace a former open terrace where around 1,100 away supporters can be accommodated; to one side of this stand is Police Control Box at one end of the ground. In addition up to 500 seats can also be made in the new Bristow's Bench Stand for away supporters as well, outside the ground behind the home end and next to the Club shop is a programme shop which is worth a look.



Driving Directions



Follow the M5 to the end and continue on the A38 and then just at Kennford Junction take the left hand lane onto the A380. On reaching Kingskerwell, take the first exit at the large roundabout (Signposted Torquay Hospital/ Torquay/Teignmouth) onto the A3022 and after one mile turn left towards Torquay Hospital on Hele Road. After 700yards take the first exit into Teignmouth Road then at the next roundabout take the second exit into Westhill Road for Warbro Road then its 9th right at the top of the hill to the ground. Street parking can be found around the ground if the gates are open use Westlands School.

Public Transport



Train to **Torquay Railway Station** turn left out of the station into Rathmore Road and follow the road down cross over the road and take a right into Falkland Road with Kings Garden on your right walk to the end of the road and walk straight on at the end of the road, go into Lucius Street and follow the road round past the church into Tor Hill Road keep left into Castle Circus past the clock tower, walk then go left into St Mary's Church Road (Long Hill Walk past a beautiful Georgian church) cross the road and turn left into Bonshill Road walk along till you get to Jubilee House then turn left into Derwent Road, turn right into Victoria Park Road the ground is a the top of the road, and turn left into St Pauls and then right into Maham Road.

Admission

Marsh Toyota Away Stand

Adults £17, Over 65's/Students £13, Under 16's £6

Where to have a Drink

The local Torquay social club behind the stands is a good place to drink or walk down on to Babbacombe Road to the Dog & Duck which welcomes away fans and there is good beer and banter with the staff this is ten minutes from the ground.

Wealdstone

Ground - St.George's Stadium Grosvenor Vale, Ruislip, HA4 6JQ,

Telephone: 01895 637487

Fax: 0208 9074421

Capacity: 2,640 (Seated 329)

Team Nickname: The Stone, The Royals **Year Ground Opened**: 1938 (Runslip Manor)

Pitch Size: 114 x 76 yards Undersoil Heating: No Shirt Sponsors: GDF Lewis Kit Manufacturer: Kelme

First Kit: Blue and White Shirt with Blue Shorts and Blue socks

Away Kit: White shirts White shorts White socks

Website: www.wealdstonefc.com

Programme: £2



Ground Guide

The Vale continues to be improved with the introduction of new terracing, safety barriers and in 2009 a new covered stand ('Brian Collins' Corner). In the Summer of 2012 a new club shop was added, along with a new Tea Bar located behind the dug-outs on the half-way line as well as additional raised terracing. In the Summer of 2013, the Supporters paid for and built a new mobile stand ('Bulla Stand') which has been positioned behind the goal at the old 'Tea Bar' end and more cover has been added at the Gun Turret End ('Roy Couch' stand) providing further covered accommodation for the fans.



Driving to the Ground



From the M1 follow the signs for Heathrow Airport on the M25 then come off at Junction 16 onto the A40, then come off at the Polish War Memorial junction for the A4180 sign posted to Ruislip, continue on West End Road, right into Grosvenor Vale after approx. 1.5 miles, the ground is at the end of the road. From the M25 take Junction 16 off the M25 onto A40. Then follow the above directions.



Public Transport & Walking







Using the Metropolitan, and Piccadilly lines to **Ruislip Manor Station** turn left out of the station, then first right into Shenley Avenue, third left into Cranley Drive, the ground is 50 yards on the left.

From **Ruislip Underground Station** (Metropolitan Line) Turn left and walk up the stairs turns left again and go over the bridge into West End Road, walk down approx 200 yards and turn left into Grosvenor Vale.

From **Ruislip Gardens Underground Station** (Central Line) turn right into West End Road and keep going for approx 1/2 mile turn right into Grosvenor Vale, the ground is at the end of the road.

Admission

Adults £17 OAP's/Students £10 Under 16's £2

Where to Drink

Two minutes from Runslip Station is Sweeney's at 101 High Street where good beer and ale are had with friendly staff and heading towards the ground is the Bell Inn at 298 West End Road from Runslip Gardens Station which is a eleven minutes' walk from the ground and has a good restaurant as well as selling good beer and is rustic from the outside.

Woking

Ground - Kingfield Stadium Kingfield Road, Woking GU22 9AA

Telephone - 01483 772 470
Capacity: 6,000 (2,500 Seated)
Team Nickname: The Cardinals
Year Ground Opened: 1922
Pitch Size: 114 x 76 yards
Undersoil Heating: No

Shirt Sponsors: Boz Fruit and Veg

Kit Manufacturer: Addidas

First Kit: Red and White Shirt with Black Shorts and red and white socks

Away Kit: blue shirts blue shorts blue socks

Website: www.wokingfc.co.uk

Programme: £2



Ground Guide

The ground has an impressive and has a capacity for 6,000 and a modern looking single tiered stand at one end of the ground called the Leslie Gosden Stand, towers above the rest of the stadium. At the other end is a small covered terrace, called the Kingfield Road End, whilst on one side there is a small open terrace, called the Chris Lane Terrace. On the other side are a couple of small covered seated stand, with terracing beside the, called the Moaners End one nice feature is the abundance of greenery, with lots of trees surrounding the stadium.



Leslie Gosden Stand from the Tennis Courts

Driving to the Ground

North



Exit M25 Junction 11 takes the A317 and then the A320 towards Woking. Continue on the A320 through Woking town centre. Then follow the road left over the Railway Bridge and passing a Woking Community Hospital on your left you will come to a fork in the road, take the left fork into Claremont Road towards Old Woking then at the bottom of Claremont Road

turn left onto Kingfield Road and the entrance to the ground is down on the right opposite the Leisure Centre.



Chris Lane Terrace





Exit M25 Junction 10 and follow A3 towards Guildford. Leave at next junction onto B2215 through Ripley and join A247 to Woking. Turn right at the roundabout into Wynch Hill Lane, towards Old Woking and this road leads into Kingfield Road and the entrance to the ground is down on the right opposite the Leisure Centre.

Public Transport & Walking



Train to **Woking Railway Station** which is about a mile away from the ground and is around a 15-minute walk. Exit the station on the opposite side of the station to the town (Station Approach/Oriental Road side). Turn Right down Station Approach and at the bottom, turn left onto Claremont Road. At the end of Claremont Road turn left on Wynch Hill Lane, which then becomes Kingfield Road when you cross the bridge then cross the road and go down Westfield Avenue past the Rifle Club on your left and the ground is 200yards down the left. Or continue and take a right into the Car Park and walk up to the ground.



The Main Stand

Admission

Adults £17 Over 65's/Students £10 Under 16's £5

Where to Drink

The Cardinals Bar situated behind the Main Stand where away and neutral fans are normally welcome and there is usually a good and lively atmosphere there'. It also has a large screen television showing Sky Sports. However, away and neutral fans are only allowed in when there is non segregation of fans for the forthcoming match.

The nearest pub to the ground is the Kingfield Arms. It is located about 400 yards from the ground down Kingfield Road towards Old Woking. The landlord is friendly and caters for Football fans. There is also the Crown & Anchor at 100 High Street Old Woking which is 700yards past the ground both pubs are in the Camera guide for ale drinkers.

Wrexham

Ground - Racecourse Ground, Mold Road, Wrexham, LL11 2AH

Main Telephone No: 01978 262 129

Fax No: 01978 357 821

Capacity: 10,500* (All seated)
Team Nickname: Red Dragons
Year Ground Opened: 1864
Pitch Size: 114 x 76 yards

Undersoil Heating: No Shirt Sponsors: Expedia Kit Manufacturer: kappa

First Kit: Red Shirt with White Shorts and red and white socks

Away Kit: Green shirts white shorts Red socks

Website: www.wrexhamafc.co.uk

Programme: £2



Ground Guide

The Racecourse is still an old fashioned football ground with a large home terrace, which the Kop Terrace unfortunately is now closed. The stadium also has a blend of the old and the new, with the Mold Road Stand, having a modern interesting design.



University Stand

At the other end is the Glyndwr University Stand is a two tiered stand, and all seated, it also has an electric scoreboard on its roof. On one side is the Yale Stand and got its name from

the Yale College, which was situated behind this stand and is given to the Away fans are now housed in the upper tier of the Stand, at one side of the pitch, towards the Glyndwr University Stand. It is a fair sized two tiered stand, which is now all seated, having previously had terracing at the front. Opposite is the Mold Road Stand, this side of the ground has been unused it is semi-circular in design with a capacity of 3,500 seats and features an unusual roof design.

Driving to the Ground



From The North:

Take the M6 to Junction 20A on to the M65 for North Wales/ Chester then at Junction 15 take the exit for Chester/ Wrexham then continue on to the A55 and at Junction 38 take the A483 towards Wrexham (this is the Wrexham by-pass). Leave the A483 at Junction 15 on to the A541 Mold Road. At the roundabout take the first exit on to Mold Road then go straight through the next roundabout and the ground is 200 yards from this junction on the left.



From The South:



Take the M54 from the M6 (Junction 10A Northbound). Follow the M54 to the end of the motorway and join the A5 towards Shrewsbury. Continue on the A5 past Shrewsbury and Oswestry and then join the A483 towards Wrexham. Stay on the A483 as you reach Wrexham (this is the Wrexham by-pass). Leave the A483 at Junction 15 on to the A541 Mold Road. At the roundabout take the first exit on to Mold Road then go straight through the next roundabout and the ground is 200 yards from this junction on the left. There is also parking available at the nearby Glyndwr University (£3) or NEWI on the Plas Coch Retail Park which cost £2



The kop

Public Transport & Walking



Train to **Wrexham Railway Station** is located next to the ground and is a one minute walk to the ground.

Admission

Adults £16, Over 60's/Under 21's £12, Over 80's/Under 16's £5, Under 11's £2

Where to Drink

The Plas Cochis a restaurant type pub, with a large beer garden, that is located past the ground going away from the town centre, near to the Sainsburys Petrol Station. It is about a five minute walk away from the stadium'. The pub is on the Plas Coch Retail Park opposite NEWI, where you can also park for the afternoon, at a cost of £2.

The Golden Lion in Chester Road where the local beer from the Sandstone Brewery, Plassey Brewery and Wrexham Lager Brewery or on Hope Street is the Horse and Jockey which is Wrexham's oldest surviving pub friendly conversation can always be found beneath the timbers of this historic inn in another fantastic old style traditional pub.

Yeovil Town

Ground - Huish Park, Lufton Way, Yeovil, Somerset, BA22 8YF

Main Telephone No: 01935 423 662

Fax No: 01935 473 956

Capacity: 9,665 (Seating 5,212)
Pitch Size: 115 x 72 yards
Team Nickname: Glovers
Year Ground Opened: 1990
Undersoil Heating: No

Shirt Sponsors: Jurassic Fibre **Kit Manufacturer**: Hummel

First Kit: Green & White Shirt with White Shorts and Green and white socks

Away Kit: Red shirts Red shorts Red socks

Website: www.ytfc.net

Programme: £3



History Facts & Records

Founded – 1890

Years at Today's Ground -26 Years

First Admitted to the Football League – 2005

First Official Floodlit Match – October 1960 Huish Athletics Ground

Highest Attendance – 17,123 v Sunderland, in the FA Cup Fourth Round 29/ 01/1949 Huish Athletics Ground

Highest Score for – 17 – 1 v Yeovil GWR Somerset Senior Cup 1901

Highest Against – 0–6 v Stevenage, 14 April 2012

Highest Scorer in a Season & Highest Scorer Overall – 57 Johnny Hayward 1906/07 548 goals (1906–28)

Player with most First Team Appearances – Len Harris, 691 (1958–72)

Former Names

Yeovil FC, 1890 - 95 Yeovil Casuals, 1895 - 1907 Yeovil and Petters United 1907 - 1947

Former Grounds

Dorchester Road (1895 – 1902) The Huish Athletics Ground (1902 – 1990)**

Ground Guide

The move to a new ground in 1990 from the old Huish Athletic Ground which had a large slop from one side to another, that slope has gone, but the team have continued to impress by reaching the second tier of football for the first time in 2013.

Both sides of the ground are similar looking stands and are of the same height. They are both cantilevered, covered single tiered stands that are all seated. Each stand has windshields to either side. The only differences between these stands, is that the Augusta Westland Community Stand has some executive boxes running across the back of it, plus the dug outs and players tunnel.



Opposite is the Screwfix Community Stand has a press box suspended from beneath its roof and a small simple looking electric scoreboard. At one end is the medium sized Thatchers Gold Stand Terrace, which is covered and for home supporters and again has windshields to either side.

Opposite is the Copse Road Terrace, which is given to away fans. This is smaller and uncovered. Oddly the steel work is in place at the back of this stand to incorporate more

terrace space, but the concrete rows have so far not been added. Perched above the rear of this stand is a large electric scoreboard.



Driving Directions



Leave the M5 at Junction 25 and take the first exit onto the A358 (Signposted Yeovil/ Weymouth) drive down this to the next roundabout (with burger King on the right) take the first exit onto the A303. At the second roundabout called the Cartgate roundabout and take the second exit onto the A3088 towards Yeovil. Follow the road for around four miles until you reach a roundabout with the Westlands Airfield in front of you. Take the first exit at this roundabout and then continue straight on, crossing a number of roundabouts. As you pass the entrance to an Asda superstore, take the next left for the ground, which can be seen from the road. There is a fair sized car park at the ground, which costs £2. Otherwise there is plenty of street car parking to be had on the roads leading down to the ground.



Train to Yeovil Junction Railway Station then take South West Coaches 68 bus to the bus Station then take the Busses of Somerset 51 bus to Forde Way at Ford Park then walk to the end of the street and turn left into Western Avenue then take first right into Corspe Road and follow it left to the ground

Admission

Screwfix Stand (Seating): Adults £17, Over 65's £10, Under 22's £10, Under 16's £6 Copse Road (Terrace): Adults £16, Over 65's £14, Under 22's £12, Under 16's £5



Away End

Where to have a Drink

The Bell" on Preston Road which is 25 minutes away from the ground but I love the bell. Food is very good and very reasonably priced. The staffs are helpful the wine is always at the right temp and the beer also. The whole place has a really nice atmosphere and I love the way it is divided up into several different areas. It's so much better than the Airfield Tavern, Both in food quality and price. To get there quickly take the train to Taunton then walk up to the parade and then take the First in Bristol, Bath & the West Bus 54 Yeovil Hospital on Kingston and its five minutes to the pub.

There is also the Airfield Tavern, Alvington Lane and the Anvil which is beside Preston Primary School and not too far from the ground but Yeovil FC have often been known to erect a large marque for certain matches, allowing fans to shelter slightly from the elements and purchase a drink from a limited range of beer. Inside the concourses of the ground fans can also enjoy the expected range of drinks.

York City

Ground – The LNER York Community Stadium, Monks Cross, Kathryn Lane, Huntington, York, YO32 9LF

Main Telephone No: 01904 624447

Fax No: 01904 631457

Capacity: 8,000 (Seated 3,409) **Pitch Size:** 115 x 74 yards

Team Nickname: The Minstermen Year Ground Opened: 2020 Undersoil Heating: No Shirt Sponsors: JMP Kit Manufacturer: Puma

First Kit: Red Shirts White Shorts and White socks **Away Kit**: White shirts Royal Red shorts White socks

Website: www.yorkcityfc.com

Programme: £3



History Facts & Records

Founded – 1902 (Reformed 1922)

Years at Today's Ground – 83 years

First Admitted to the Football League – 1929 for Ashington FC

First Official Floodlit Match - October 1959


Highest Attendance – 28,123 v Huddersfield Town, FA Cup Sixth round 5/03/1938

Highest Score for – 9-1 v Southport Division Three North 2/02/1957

Highest Against - 0-12 v Chester City Division three North 1/02/1936

Highest Scorer in a Season - 56 William (Bill) Cowie 1928/29

Highest Scorer Overall – 143 Norman F Wilkinson 1954-66



Norman F Wilkinson (1931 - 2011)

Player with most First Team Appearances – Charles B (Barry) Jackson 1958 – 70

Former Grounds

Minster Fields (1902 – 17) Fulfordgate (1922 – 32) Bootham Crescent (1932 – 2020)

Ground Guide

The stadium has all-seated capacity of 8,000, it comprise four stands; the East Stand (Main Stand), the West Stand, the North Stand and the South Stand. The three-floored East Stand is to accommodate hospitality guests, players, officials and the media, and will be connected to the adjacent retail and community facilities.



Main Stand & South (Cinema End)

The East and West stands stretch the length of the playing field, and each corner will host stadium facilities, including match day emergency services, stewarding, groundsman accommodation, plant space and a fan zone. The seats will be coloured red, white, yellow and blue, a combination of the colours of York City and York City Knights RLFC teams.

The pitch was laid with reinforced natural grass, with provision to counter frost. The dimensions for football matches will be 105 by 68 metres (115 by 74 yards), with 3-metre-wide run-offs on the sides and 6.5- metre-wide run-offs behind the goals, which will meet Grade 4 FIFA recommendations. The dimensions for rugby league matches will be 100 by 68 metres (109 by 74 yards), with 6-metre in-goal areas, and 3-metre-wide run-offs on the sides and after the dead ball lines.

Adjoining the stadium will be the leisure complex, which will include a 25-metre, six-lane swimming pool, a sports hall for netball, badminton and basketball, a gym with dance and spinning studios, an adventure sports zone and three 3G five-a-side pitches. A community hub will house health and well-being services for York residents and visitors, including clinical services, an independent living assessment centre and a library



North End

Driving Directions

South



Take the A1 (M1) to Junction 44 and merge onto the A64 for 18 miles to Huntington Roundabout keep in the two left lanes and take the first exit at the roundabout and at the next roundabout take the first exit onto the A1036 then take the 4th exit at the Jockey Lane roundabout and at the next go straight on then at Aldi take a left into Kathryn Lane and the ground is in front of you away support take the second exit everybody else take the first exit plenty of parking



From the A1 take junction 47 and take the first exit onto the A59 till Poppleton roundabout then take the first exit onto the A1237 and go straight on at the next four roundabouts and at the Monks Link roundabout take the third exit and straight on at the next roundabout and at the junction takea right drive up to Aldi then take a left into Kathryn Lane and the ground is in front of you away support take the second exit everybody else take the first exit plenty of parking

Public Transport & Walking



Leave York Railway Station and take the First Bus in York 9 or 12 to Monks Cross and drops you of at Huntingdon House and it's a short walk down Kathryn Lane to the ground

Admission

Popular Side (Seating)
Adults £15,
Concessions £10

Where to drink

There is a supporter's club Bar, which is situated on one corner of the ground that overlooks the away end. City allows away supporters. Otherwise the nearest pub to the ground is the Hogshead on Huntingdon Road or the Blacksmith Inn in the Old Village on the Huntingdon Road both are 30 minutes walks so take a pint in the city centre then take the bus to the game.